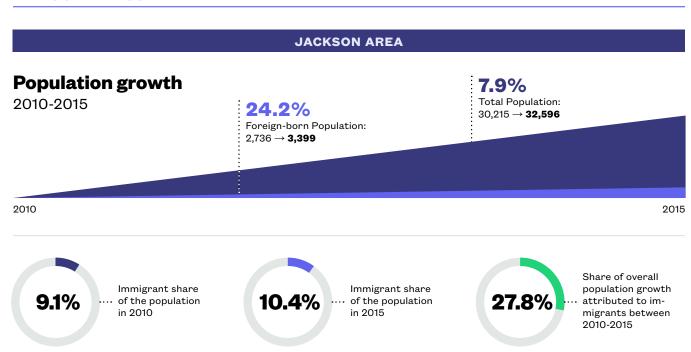
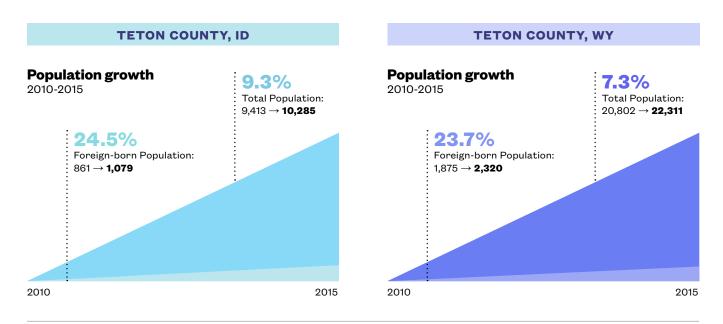


Immigrants in Jackson Hole

A Snapshot of the Demographic and Economic Contributions of Immigrants in the Jackson Area¹

DEMOGRAPHICS





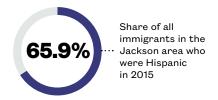
JACKSON AREA

4,588

Number of Hispanic residents in 2015

48.8%

Share of Hispanic residents who were foreign-born



TETON COUNTY, ID

Top regions of origin for immigrants



TETON COUNTY, WY

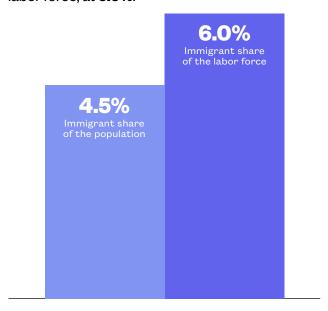
Top regions of origin for immigrants



LABOR MARKET²

GREATER JACKSON REGION

In the Greater Jackson region, foreign-born residents made up **4.5%** of the overall population. However, they made up a higher share of the labor force, at **6.0%**.



Labor force participation rate

Foreign-born	71.0%
U.Sborn	67.0%

Share of population that is working-age*



Employment rate

Foreign-born	94.0%
U.Sborn	94.0%

GREATER JACKSON REGION


Immigrants play a critical role in several **key industries** in the Greater Jackson region. They make up significant shares of the workforce:



EDUCATION

GREATER JACKSON REGION

Among the overall population in the Greater Jackson region, those in Wyoming have **much higher levels of educational attainment** than those living in Idaho.



For more city, district, and state-level data, visit **MapTheImpact.org** and explore our interactive map.



- For the purpose of this report, the 'Jackson area' refers to Teton County, ID, and Teton County, WY. The 'Greater Jackson region' refers to both Teton counties in Idaho and Wyoming, as well as Sheridan, Park, Lincoln, and Big Horn counties in Wyoming; and Madison, Jefferson, and Fremont counties as well as the parts of Bingham county outside of Fort Hall Air Base in Idaho. All data come from 5-year samples of the American Community Survey from 2010 and 2015. Data for the Jackson area come from official U.S. Census Estimates available from the 5-year ACS through the U.S. Census FactFinder. Data for the 'Greater Jackson region' come from analysis of publicly available microdata. For one year of the multiyear sample, 2011, the statistical areas available for analysis were slightly different than the other years of data. For 2011, data for Sublette, Sweetwater, and Uinta counties in Wyoming are included, while data for Sheridan and Big Horn are excluded. Similarly, in Idaho, data from Lemhi, Custer, Clark, Butte, and Bonneville are included, while data from Big Horn is excluded.
- 2 These numbers come from the 5-Year ACS Microdata Sample from IPUMS and reflect the characteristics of the Greater Jackson region.